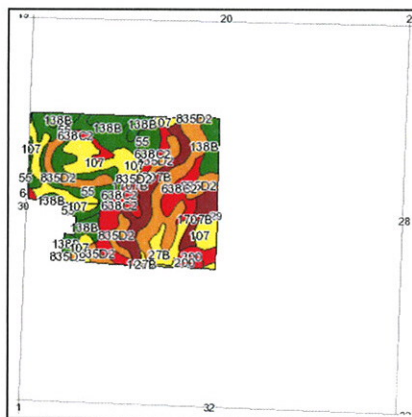
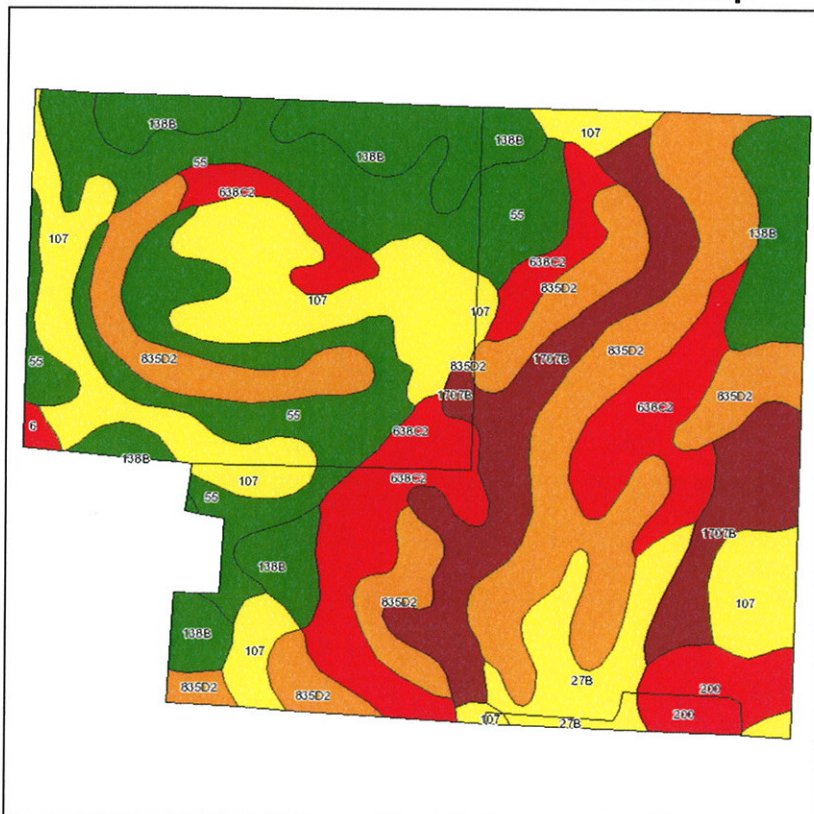


Soils Map












State: **Iowa**
 County: **Dickinson**
 Location: **029-100N-037W**
 Township: **Diamond Lake**
 Acres: **111.4**
 Date: **9/16/2011**



Maps provided by:

 ©AgriData, Inc 2008
 www.AgriDataInc.com

Fsa borders provided by the Farm Service Agency as of May 23, 2008.
 Soils data provided by USDA and NRCS.

Code	Soil Description	Acres	Percent of field	CSR Legend	Non-Irr Class	CSR	Corn	Soybeans
835D2	Omsrud-Storden complex, 9 to 14 percent slopes, moderately eroded	24.2	21.7%		IIIe	35	132	42
55	Nicollet loam, 1 to 3 percent slopes	20.4	18.3%		I	73	183	59
107	Webster silty clay loam, 0 to 2 percent slopes	19.4	17.4%		IIw	70	179	57
638C2	Clarion-Storden complex, 5 to 9 percent slopes, moderately eroded	15.2	13.6%		IIIe	52	156	50
1707B	Delft-Terril complex, 1 to 5 percent slopes	12.6	11.3%		IIe	59	165	53
138B	Clarion loam, 2 to 5 percent slopes	12	10.8%		IIe	73	183	59
27B	Terril loam, 2 to 5 percent slopes	4.3	3.9%		IIe	71	181	58
200	Cylinder complex, 0 to 2 percent slopes	3	2.7%		IIs	45	146	47
6	Okoboji silty clay loam, 0 to 1 percent slopes	0.3	0.3%		IIIw	43	143	46
Weighted Average						58.9	164.3	52.7